

# **Overarching System Team**

Cecelia DeLuca

NOAA Environmental Software Infrastructure and Interoperability (NESII) NOAA ESRL/University of Colorado

> HIWPP/NGGPS Program Meeting February 10, 2016

# **Objectives**



- 1. Provide a portable, high performance, **unified software infrastructure** for use in operational prediction models at NCEP.
- 2. Coordinate and provide to NCEP a document on **code**, [data, and documentation] management for NEMS-based modeling applications and suites.
- **3. Promote communication** and coordinated software development across the NGGPS teams and related efforts at EMC and NOAA.

# Unified Software Infrastructure Coupled NEMS Deliveries



### Milestones

Define and deliver a sequence of increasingly capable coupled modeling applications

 Delivery schedule for NEMS applications: <u>https://docs.google.com/spreadsheets/d/1RS-fTBYnfSIWrJYfalD2IAI-bUOGM0frNPEMI0\_ND28/edit#gid=0</u>

Applications and activities include (but are not limited to):

- Unified Global Coupled System (UGCS) Seasonal Scale
- Regional-Hydrology
- Whole Atmosphere Model Ionosphere Plasmasphere Electrodynamics Integration
- Unified Global Coupled System Weather Scale (HYCOM integration)

# Unified Software Infrastructure UGCS-Seasonal 0.2



### Milestone

- atm: GSM, ocean: MOM5, sea ice: CICE, coupler: NEMS mediator
- Technically valid 3-way interaction, capable of 9 month run
- Target September 2015

### Status/Deliveries

- Running 15 days with full set of three-way exchange fields
- Testing 30 day runs but need restart to go longer
- Waiting on: Investigation of GSM memory growth every 6<sup>th</sup> timestep/hour GSM version which has a restart capability Cold start implementation sequence (NESII and EMC)
- Anticipating February 2016 delivery if GSM issues are resolved

# Unified Software Infrastructure UGCS-Seasonal 0.2



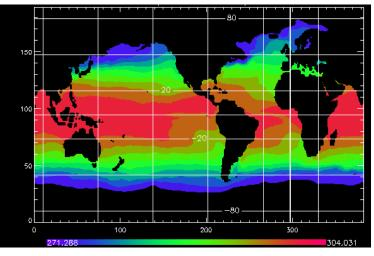
#### Lead and Collaborators

- Collaboration of NESII team (Fei Liu, Gerhard Theurich, Anthony Craig, Cecelia DeLuca, others), EMC (Xingren Wu, Jiande Wang, Bin Li, Mark Iredell, Suru Saha, Patrick Tripp, others), NCAR (David Bailey), COLA (Larry Marx, Jim Kinter), GFDL (Niki Zadeh), many others
- NESII organizes weekly calls with about 50 on distribution, high attendance

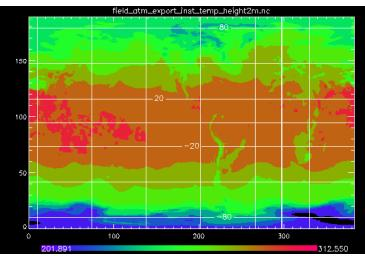
## Unified Software Infrastructure UGCS-Seasonal 0.2



SST (K)



### 2m air temperature (K)



Sample results at 15 days

GSM: T126 MOM5 and CICE: 0.5 degree with 0.25 degree tropics

# Unified Software Infrastructure Regional-Hydro 0.2



### Milestone

- atm: GSM, ocean: MOM5, sea ice: CICE, land: LIS/Noah, hydro: WRF-Hydro, coupler: NEMS mediator
- Technically valid 5-way interaction
- Target December 2015

### Status/Deliveries

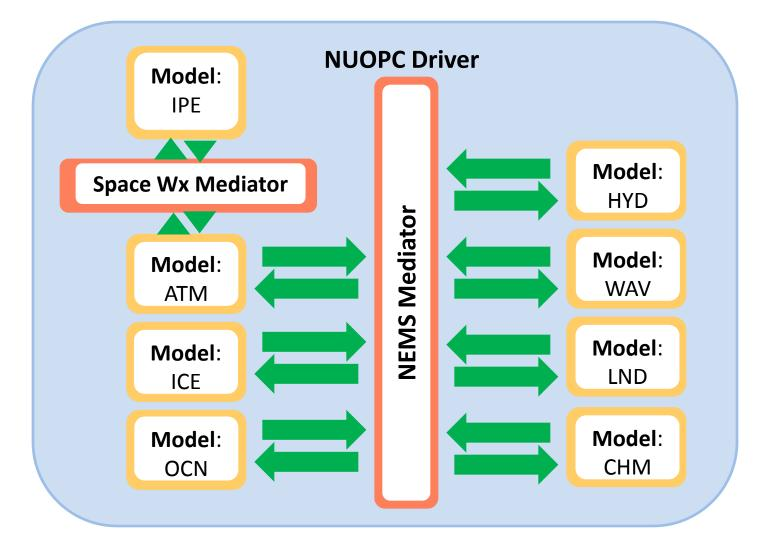
 Delivery within the next week – release page: <u>http://cog-esgf.esrl.noaa.gov/projects/couplednems/regional02</u>

### Lead and Collaborators

- Collaboration of NESII team (Rocky Dunlap, Dan Rosen, others), EMC (Jairui Dong, Mike Ek, others), NCAR (David Gochis, Wei Yu), NASA GSFC (Sujay Kumar, Jim Geiger), GLERL (Drew Gronewald), Navy (Sue Chen)
- NESII organizes weekly calls with about 20 on distribution

## **Components in NEMS**





Additional activities include space weather, wave, and aer/chem integration, with application milestones for each of these later in 2016.

# Unified Software Infrastructure Software Training



### Milestone

 Provide an initial NUOPC/NEMS training offering in collaboration, target December 2015

### Deliveries

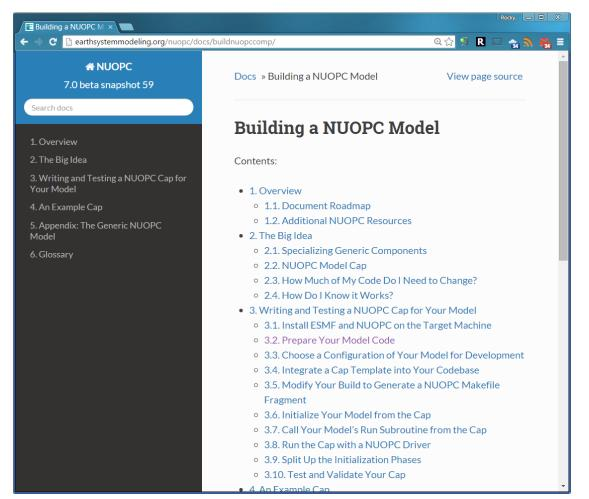
- Developed one-day basic training course: <u>http://cog-esgf.esrl.noaa.gov/site\_media/projects/couplednems/training\_1601\_emc\_final.pptx</u>
- Training courses at EMC on November 12-13, 2015 (8 trainees), January 28, 2016 (15 trainees), and January 29, 2016 (15 trainees)
- Additional courses will be provided as needed, along with sessions on more specialized topics

#### Leads and Collaborators

- Fei Liu (NRL) and Rocky Dunlap (NOAA NESII) were instructors
- Suru Saha coordinated at EMC; EMC management provided input on the class structure and curriculum

## Unified Software Infrastructure Software Training





• Delivery of guide on how to adapt a model component for NUOPC interfaces, November 2015:

http://earthsystemmodeling.org/nuopc/docs/buildnuopccomp/

## **Unified Software Infrastructure** Code and Repository Management

#### Milestones

Complete draft of code management document in September 2015

#### Deliveries

- Completed draft code management document and extended it to include documentation and data management sections <u>https://docs.google.com/document/d/1bjnyJpJ7T3XeW3zCnhRLTL5a3m4\_3</u> <u>XIAUeThUPWD9Tg/edit#heading=h.ku78qulk21xh</u>
- Plan to disseminate more broadly across NGGPS in the next month

#### Leads and Collaborators

Contributors/reviewers include DTC (Bernadet, Carson), ESRL (DeLuca, Theurich, Liu), EMC (Iredell, Tolman, Saha), NCAR CESM (Large, Vertenstein), VLab (Sperow), COLA (Kinter, Marx)

## **Unified Software Infrastructure** Code and Repository Management



## Code, Data, and Documentation Management for NEMS Modeling Applications and Suites

### Table of Contents (sample topics)

Terminology and Background Modes of Use and Implications Software Requirements and Expectations Tools and Options: Collaboration Environments and Workflow Software Tools and Options: Repository Software and Services **Repository Access and Use Procedures NEMS** Repository Guidelines for Software Checkins and Updates Proposed Processes for Coordinating Software Across NEMS **Documentation Requirements and Expectations** Tools and Options: Preparation of Documentation **Documentation Current Practice and Recommended Evolution** Input Data Requirements and Expectations **Pilot Projects** Acronyms

## **Unified Software Infrastructure** Communication and Coordination

### Milestones

• Communication and coordination across NGGPS as needed

#### Status/Deliveries

- Initiated documentation survey and gap analysis: <u>https://docs.google.com/spreadsheets/d/1CLT66uzJrjrsY-um0jB5hU-Gfeh3\_VCIJDA4-Ibmu5s/edit#gid=0</u>
- Logical counterpart to development of documentation policies in the Code, Data, and Documentation Management Document

#### Leads and Collaborators

Organized mainly by DTC (Bernadet) and NESII (DeLuca, Liu); others from EMC, ESRL and elsewhere have been contributing ideas and information

# **Unified Software Infrastructure** Communication and Coordination

### Milestones

Communication and coordination across NGGPS as needed

### Status/Deliveries

Initiated mailing lists (thanks to Steve Warren): nws.nems.application.leads.all.hands@noaa.gov nws.nems.component.leads.all.hands@noaa.gov nws.nggps.teams.leadership.all.hands@noaa.gov

New request: ALL NGGPS

#### Rationale

- Effective, broad communication pathways are needed for coordination
- Need to easily and consistently communicate with people in specific roles (e.g. model component leads, NGGPS team leads)



## **Unified Software Infrastructure** Communication and Coordination

### Milestones

- EMC would benefit from formation of NEMS "Change Review Board," populated with NEMS application leads
- Goal is to manage shared technical resources effectively in the delivery of NGGPS and other milestones

### Status/Deliveries

- Completed draft terms of reference
- Tentative first meeting on February 16 waiting on EMC to complete scheduling

### Lead and Collaborations

• EMC management leads, NESII support

## Summary



### Major Accomplishment

 Physically reasonable 15+ day runs of coupled atmosphere-ocean-ice system – many issues remain, and in-depth analysis of behavior has not really begun

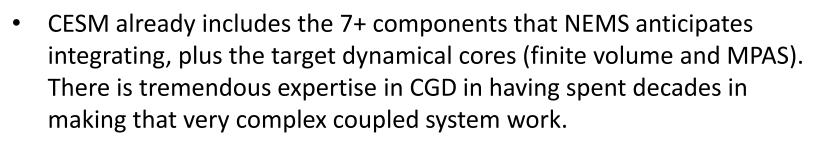
### Priority Focus Effort for FY2016

• Training at EMC; support for delivery of applications

### Most Important Issue or Coordination Need

- Need for community support and analysis of the coupled system for operational workflows and research workflows
- Believe this would benefit from discussion including EMC, DTC, CESM, COLA, and NESII
- Proposed "CIME" pilot with NCAR is important in this respect– leverages existing coupled system research workflow and components

## **Unified Software Infrastructure** Strategic Motivation for CIME Pilot



- NEMS applications will need a community-friendly environment for coupled model development. That requires the kinds of manycomponent coupled model management tools that CESM has developed over decades. It seems advantageous to leverage what has already proven valuable, accessible, and familiar to a broad coupled modeling community.
- It will benefit NEMS application developers (and collaborators such as DTC) to have a standing relationship with scientists with established expertise in many-component coupled model development, evaluation, and governance.

# **Unified Software Infrastructure** Community Mediator - CIME Pilot Project



- CIME (Common Infrastructure for Modeling the Earth) is a github community repository for storing infrastructure software
- Created by the CESM team but not specific to CESM software
- Pilot would store the NEMS mediator in CIME, where it can be treated like other community-developed components
  - NEMS components can be run within research workflows, with access to tests and diagnostics
  - NEMS mediator can be scrutinized by coupling experts and tested with a variety of community components
  - NUOPC interfaces provide a link back to operational systems
- Issues with license and access requirements must be addressed

## **Overarching System Team**

Cecelia DeLuca ESRL/CIRES/NESII Ligia Bernadet NCAR DTC Anthony Craig contracting for NESII Jim Doyle NRL MRY Mark Iredell NCEP EMC John Michalakes NOAA NWS Gerhard Theurich Fei Liu NRL/NESII Mariana Vertenstein NCAR CGD/CESM Valbona Kunkel NCEP EMC Patrick Tripp NCEP EMC In coordination with + EMC and external model component leads

+ modeling application leads, including NGGPS science/product lead

## **Supplementary Material**



## **NEMS Basics**



- The NOAA Environmental Modeling System (NEMS) is infrastructure for building coupled modeling systems
  - Examples of other coupled modeling systems: UK Met Office Unified Model, Community Earth System Model (CESM)
- NEMS is associated with a collection of model components
- External model components have a primary repository that is not at EMC
- In general, model components exchange data using the main NEMS mediator – often called a "coupler"
- Custom NEMS mediators are being built for special interactions, such as optimized 3D coupling of the upper atmosphere to the ionosphere

Introduction to NEMS: http://cog-esgf.esrl.noaa.gov/projects/couplednems/introduction

## **NEMS Modeling Applications**



- NEMS can be assembled into a number of different modeling applications, each associated with:
  - a purpose, such as seasonal forecasting
  - a set of model components
  - a set of parameters that represents a range of supported options, including grids and resolutions
- Different NEMS modeling applications can have different types and numbers of model components
- The same physical domain may be represented by different model components in different modeling modeling applications:
  - For example, in some NEMS modeling applications the ocean component may be HYCOM and in others it may be MOM5

Spreadsheet of NEMS modeling applications: <u>https://docs.google.com/spreadsheets/d/1RS-fTBYnfSIWrJYfaID2IAI-bUOGM0frNPEMIO\_ND28/edit#gid=0</u>





- NEMS is built using Earth System Modeling Framework (ESMF) infrastructure software, which provides:
  - generation and application of interpolation weights, time management classes, and other utilities
  - data structures for representing fields, grids, and model components in a standard way
- The National Unified Operational Prediction Capability (NUOPC) Layer increases interoperability by adding behavioral rules to ESMF, including:
  - a standard way of representing build dependencies
  - a standard syntax for initialization and run phases
- NUOPC wrappers or "caps" contain translations of native data structures (e.g. grids, field data, time quantities) into ESMF data structures.

ESMF site: <u>https://www.earthsystemcog.org/projects/esmf/</u> NUOPC Layer site: <u>https://www.earthsystemcog.org/projects/nuopc/</u> Performance reports: <u>https://www.earthsystemcog.org/projects/esmf/performance</u>